

# Eastern Area Planning Committee

8<sup>th</sup> September 2022

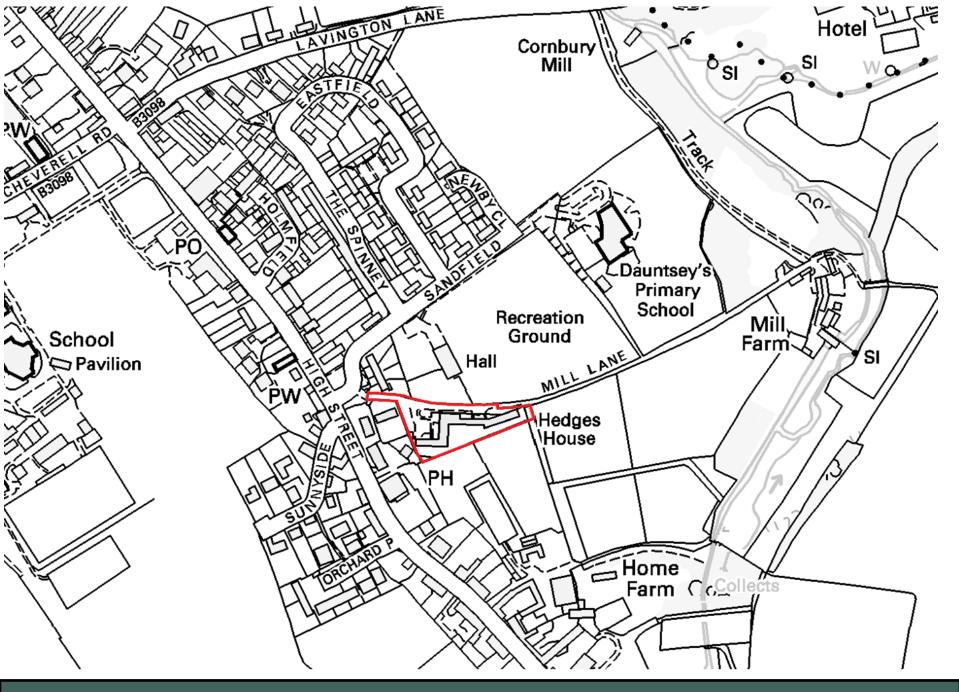
#### 7a) PL/2021/11453 Mill Lane, West Lavington, SN10 4HS

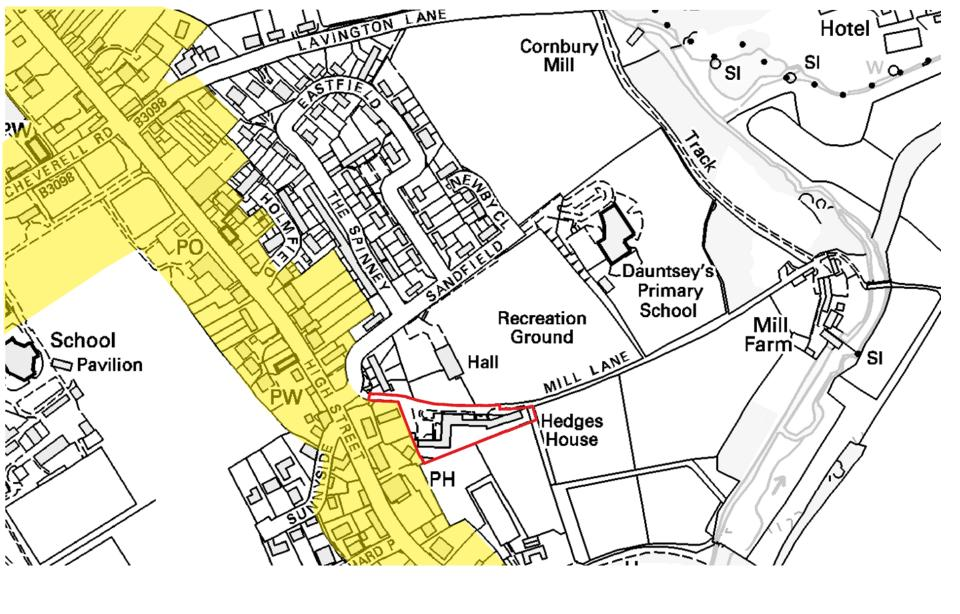
Demolition of the existing buildings and construction of 19 affordable homes together with associated parking, access and landscaping.

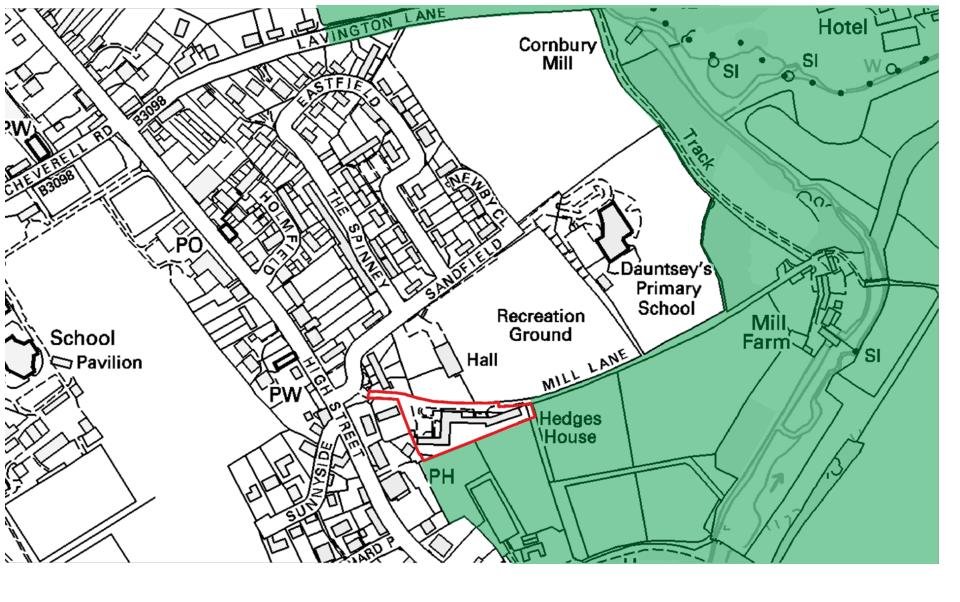
**Recommendation: CONDITIONAL APPROVAL** 

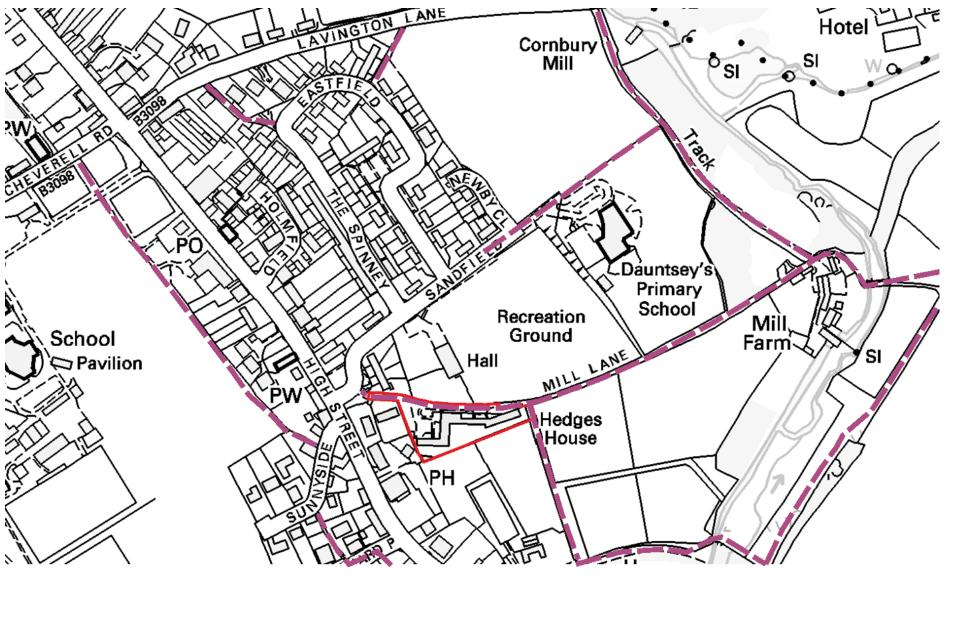






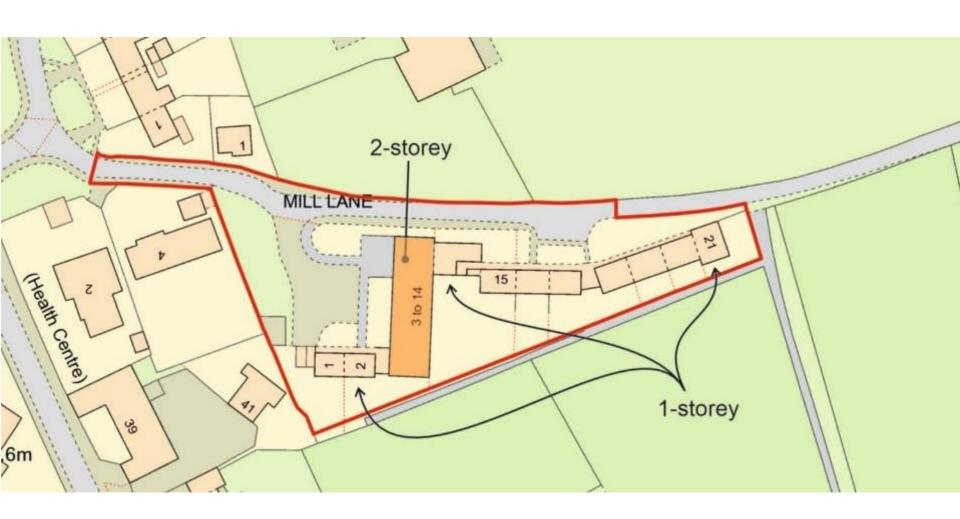








**AERIAL VIEW 2021** 











#### FACING SOUTH TOWARDS HEDGES HOUSE FROM RECREATION GROUND



FACING NORTH TOWARDS THE SITE ALONG FOOTPATH 19









View of Hedges House facing east along Mill Lane



Terraces of bungalows at the east end of the Hedges House site







Plots 1 & 2



Plots 3, 4 & 5



**Plots 6 & 7** 



Plots 8 & 9



Plot 10



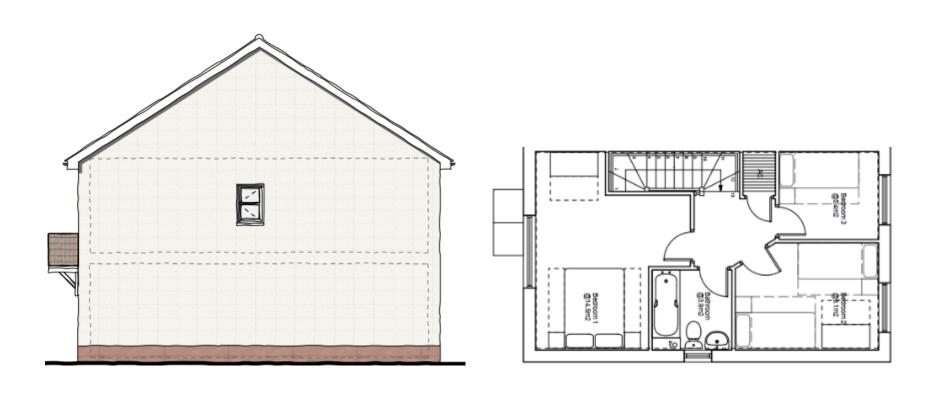
**Plots 11-13** 



Maisonettes - Plots 14-19









#### 7b) PL/2022/04255 O and S Self Storage Units, Lockeridge, SN8 4ER

Demolition of existing open-sided, steel-framed storage barn (54 sqm). Installation of 10 x Storage containers (144 sqm)

**Recommendation: CONDITIONAL APPROVAL** 

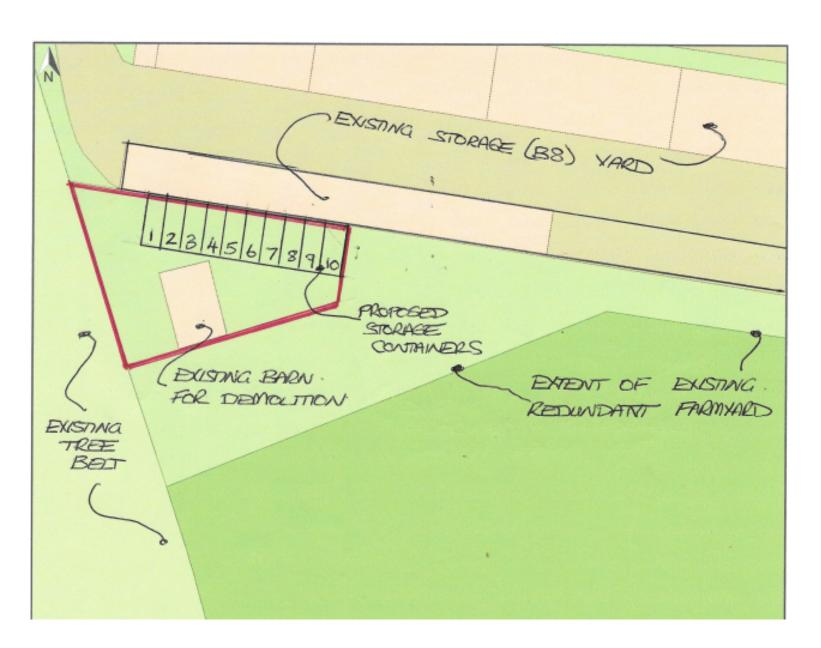




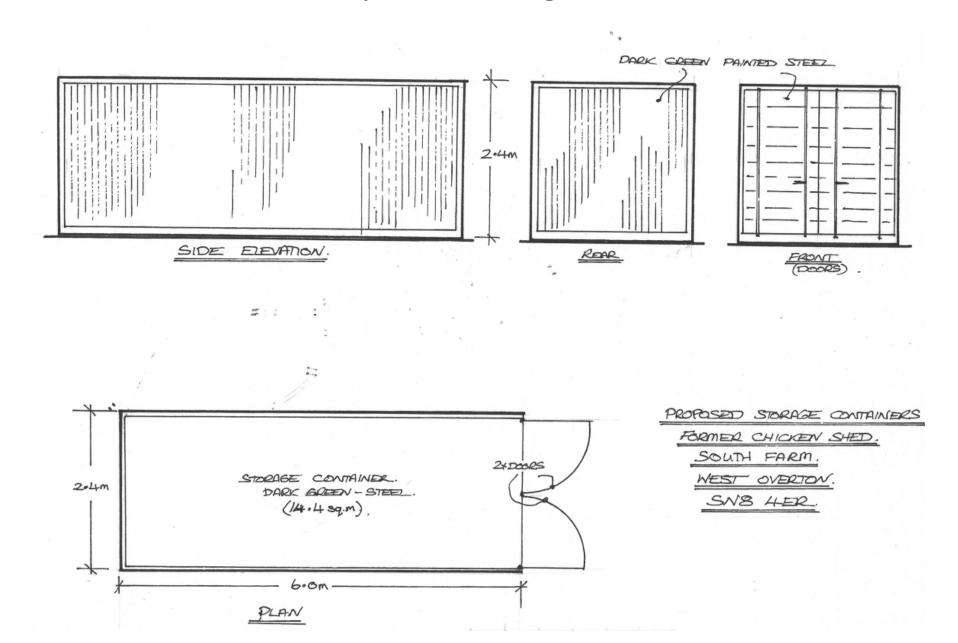
Site Location Plan

**Aerial Photography** 

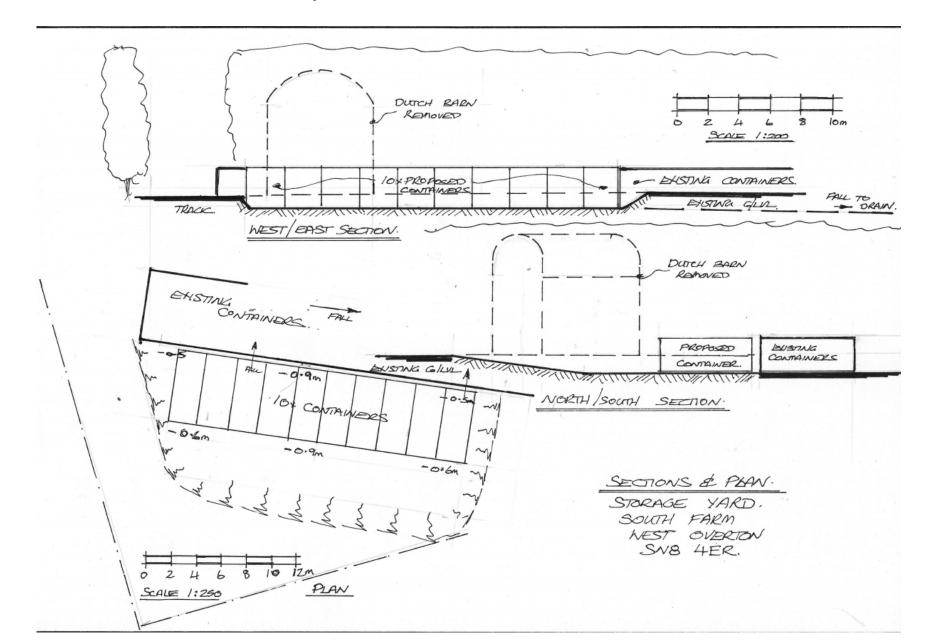
## Proposed Block Plan



## Proposed Storage unit



## **Proposed Sections and Plan**



### Photos of site







#### 7c) PL/2022/04676 Bourne Farm, Preston, Ramsbury, Marlborough, SN8 2HF

Erection of 1 No new dwelling in lieu of renewed temporary permission of use of mobile home as agricultural workers accommodation

**Recommendation: CONDITIONAL APPROVAL** 









TOWN AND COUNTRY PLANNING DEVELOPMENT CONSULTANTS

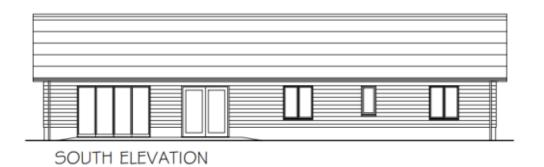
UPC OFFICE UPO.
THESE, REQUESTED HER SEA 450
THE CLOSE SHIP HIS AND ARREST ARRE

Mr A Cand

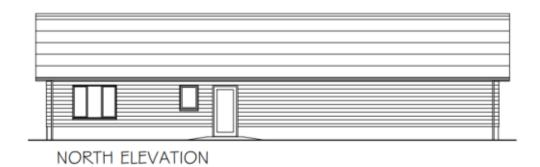
Bourne Farm, Preston

SITE PLAN - PROPOSED

LPC 2627 PR 01













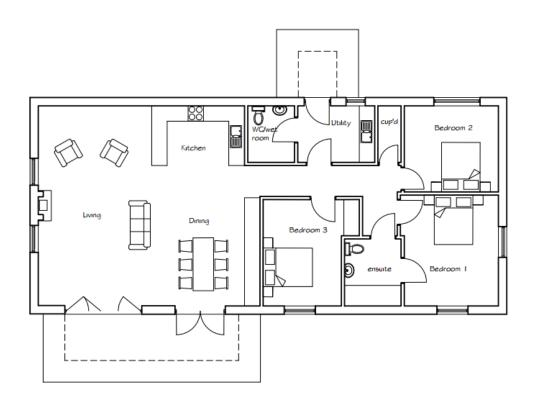
TRULL, TETOLET, GLOUCESTERSHIPE GLO ASSI THE CHIESS SHIFESS AND ARMS ASTRONOMYCOULD

Mr A Card

Bourne Farm, Preston

ELEVATIONS PROPOSED

ton Ny REV But 1488 g H Russylvan LPC 2627 PR 03





PLAN

Gross Internal Area
= 139.8m<sup>2</sup>





LPC (TRULL) LTD.,
TRULL, TETBURY, GLOUCESTERSHIRE GLO 65Q
Tel: 01 265 641433 email: admin@lpctnil.com

Mr A Card

Bourne Farm, Preston

PLAN PROPOSED

Dalen May 2012 8 Drawing Number

LPC 2627 PR 02

View from the B4196 looking north towards site entrance.



View from the B4196 looking southeast across the site.



View from the B4196 looking south towards the rear of the site.



View from Marridge Hill from a gap in the hedge looking west towards the site.





# Eastern Area Planning Committee

8<sup>th</sup> September 2022